

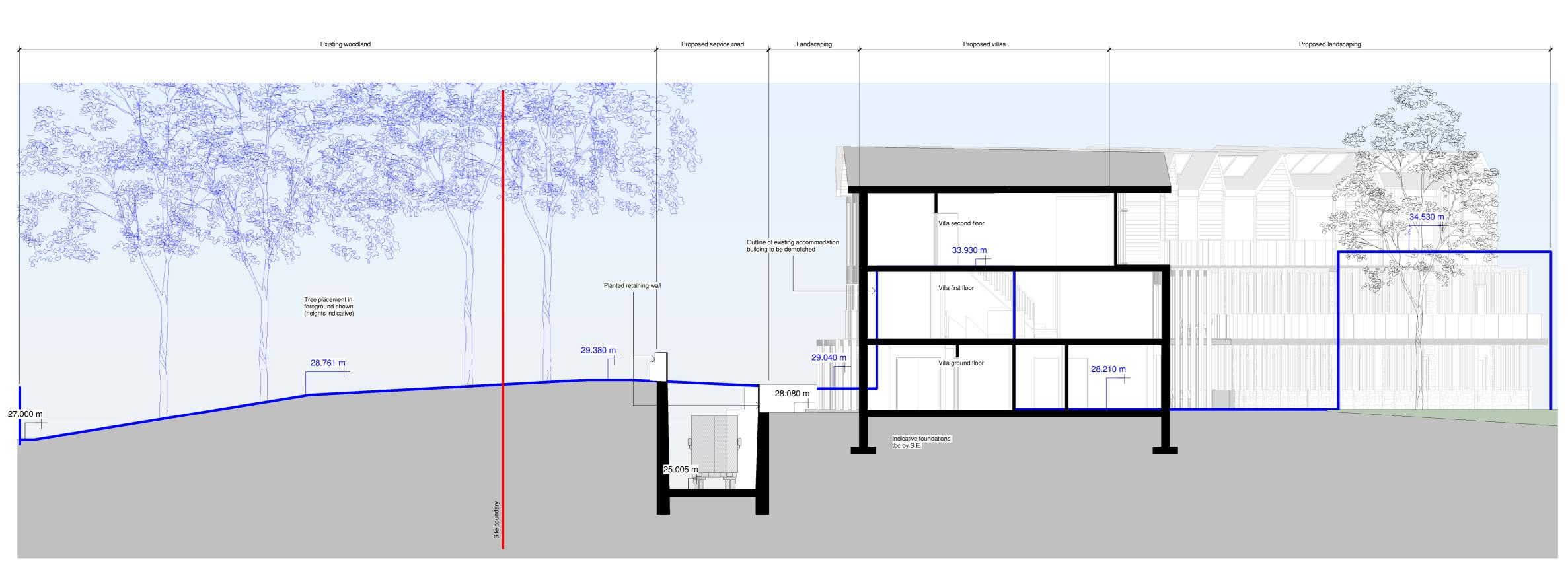


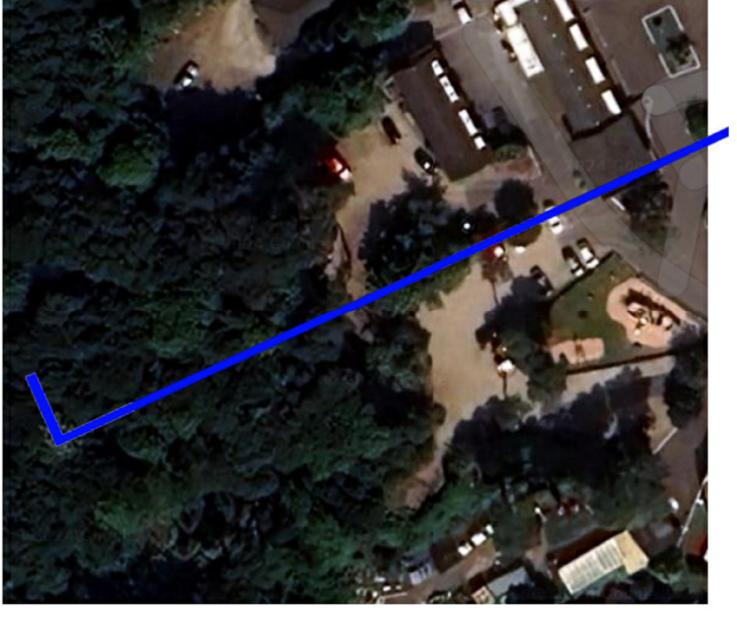
Proposed aerial image: boundary section 1

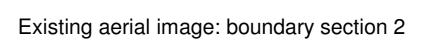
## NB. Trees in foreground shown

Do not scale from this document, unless for the purposes of planning applications where a scale bar is provided. Refer to figured dimensions only. All dimensions to be verified on site prior to construction. Report all discrepancies or ambiguities to the Document Originator immediately. This document is to be read in conjunction with relevant documents, drawings and standards.

Key Plan

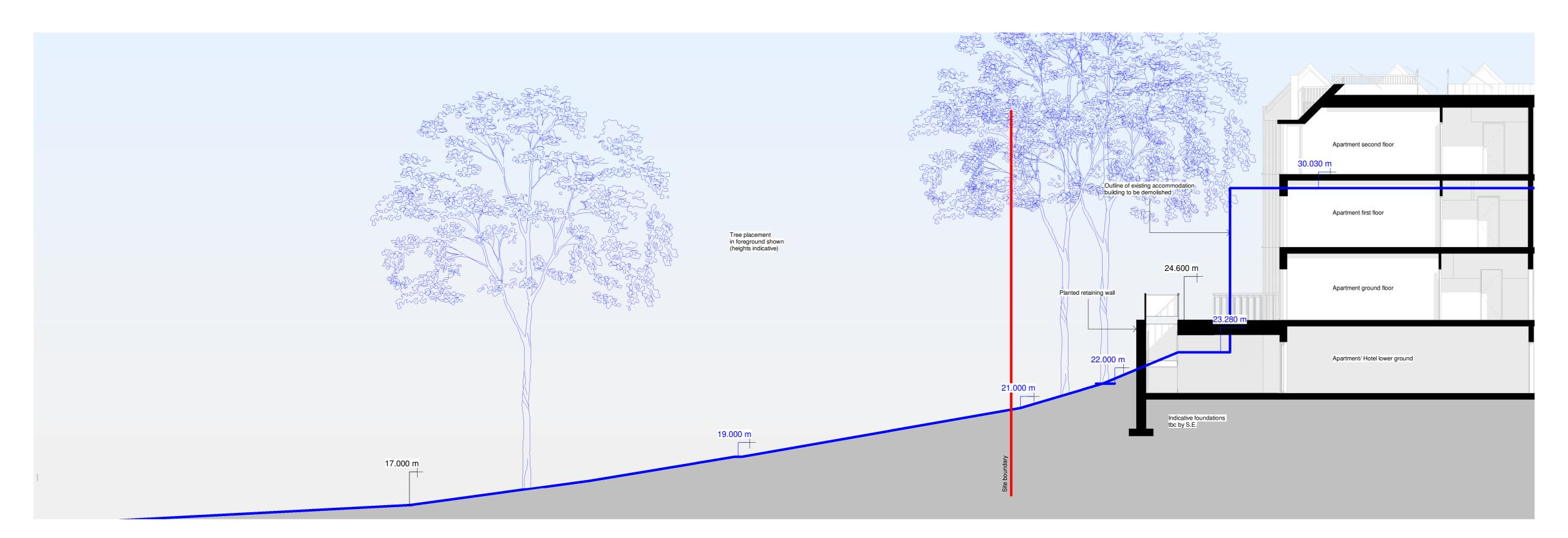






Proposed aerial image: boundary section 2

## 2. Boundary section 2





Existing aerial image: boundary section 3



Proposed aerial image: boundary section 3



3. Boundary section 3